Mineral Commodities Driving Early Settlement and Development in Southeast Missouri

#### Lead – 1720 to Present

- Mine La Motte (1720-1959)
- Valle Mines (1824-1917)
- Old Lead Belt (1864-1972)
- Annapolis (1920's-1940's)
- Indian Creek (1953-1982)
- Viburnum Trend (1965-Present)

#### Iron – 1815 to 2001

- Shepherd Mtn (1815-1864)
- Pilot Knob Upper (1838-1890)
- Iron Mountain (1845-1966)
- Pilot Knob Lower (1965-1980)
- Pea Ridge (1964-2001)
- Granite 1869 to Present
  - Graniteville (1869-Present)
  - Knob Lick (1874-Present)

# Genealogy of Iron, Granite and Lead Deposits in and around the St Francois Mountains of Missouri

Dr. Russell Myers 26 October 2021 Ozark Regional Library, Ironton, Missouri

## Four Families to Remember

 Volcanic Family, including rhyolites, iron deposits and associated granites This pioneering family built the land 1500 million years ago.

#### 2. Graniteville Clan of granites and basalts

This clan invaded our area **1300 million years ago** while other forces tried to tear the land apart.

#### 3. Cambrian Group of sedimentary rocks

The members of this group have diverse origins but all had close links to the sea, which determined where and how they settled **500 million years ago** 

#### 4. Scavenged Metal Migrants, including lead, zinc, copper and cobalt

Driven from their homes by tectonic forces **300 million years** ago they were caught in traps made by the Cambrian Group and forced to stay in the region.

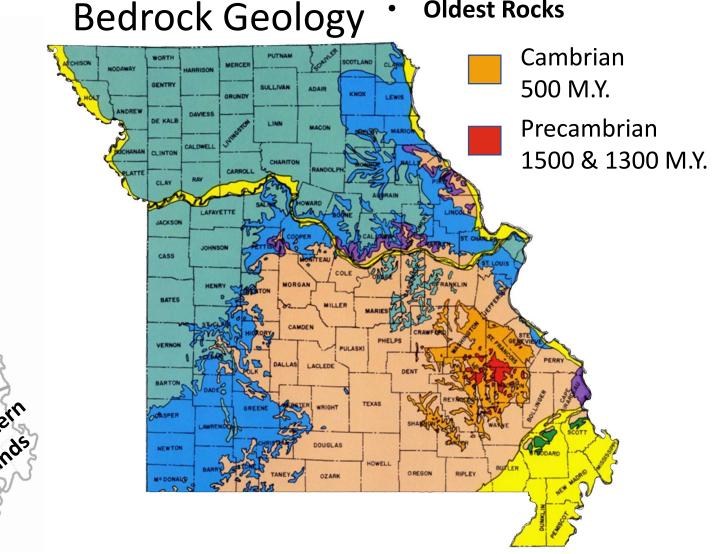
## Genealogical Thesis In a Nutshell:

Even though the Scavenged Metal family were physically trapped by the Cambrian Sediment Group, their entrapment was ultimately due to the strong character of the Volcanic Family and their resistance to change.

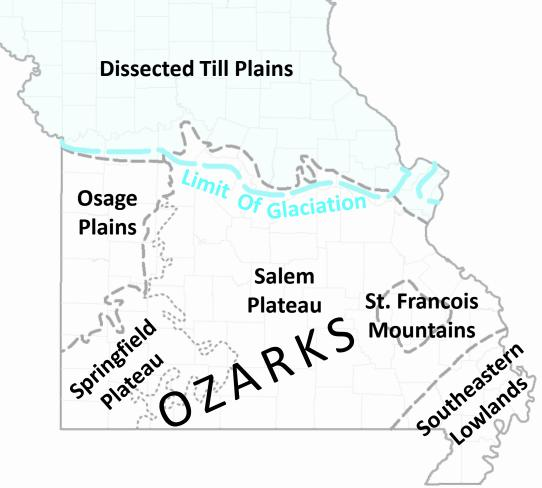
# Physiography Reflects Geology

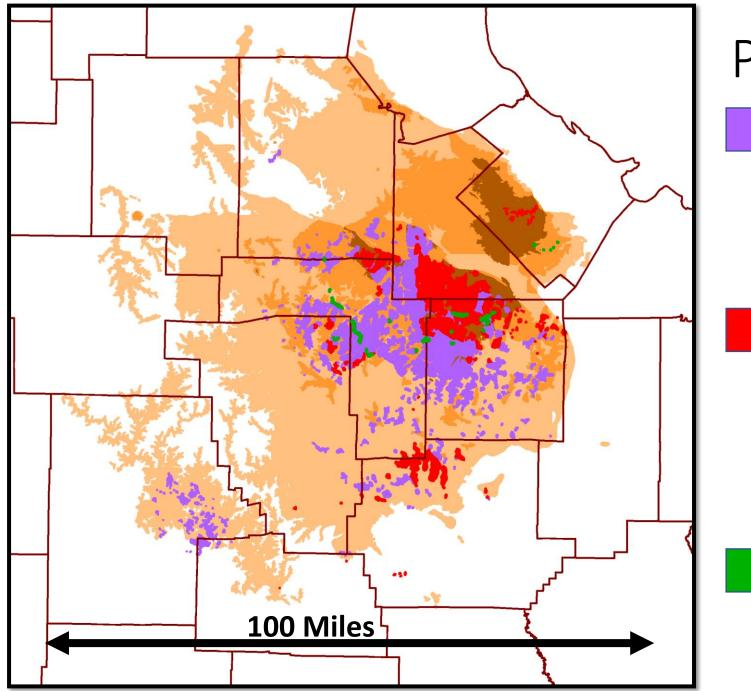
#### **St. Francois Mountains**

- **Highest Elevation** •
- **Deepest Erosion**
- **Oldest Rocks**



Physiography





# Precambrian Rocks

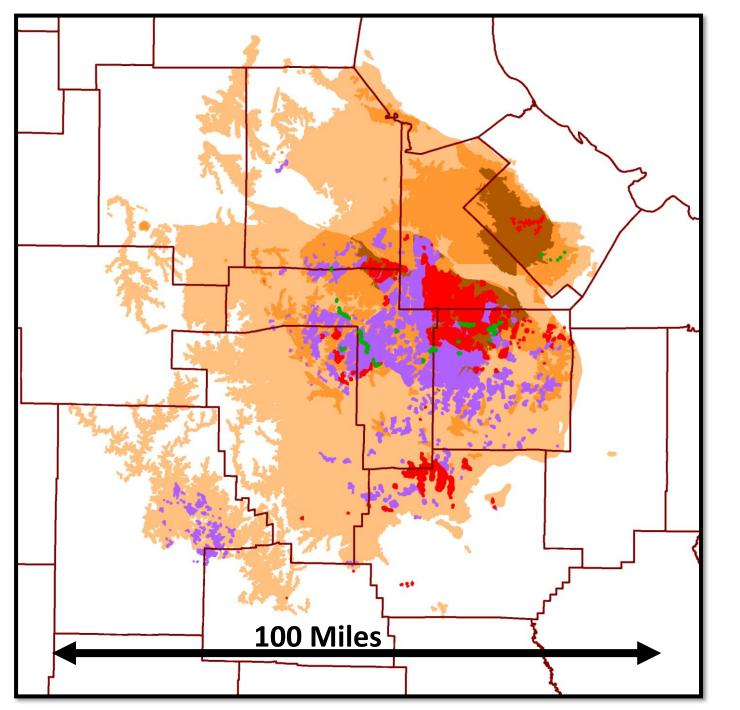
- Rhyolite Ash Flow Tuffs
- Pyroclastic Breccias

Granite Intrusions

- ~1500 million years old
  - Knob Lick
- ~1300 million years old
  - Graniteville

**Basaltic Intrusions** 

~1300 million years old



### Precambrian Resources

### Volcanic Surface Deposits

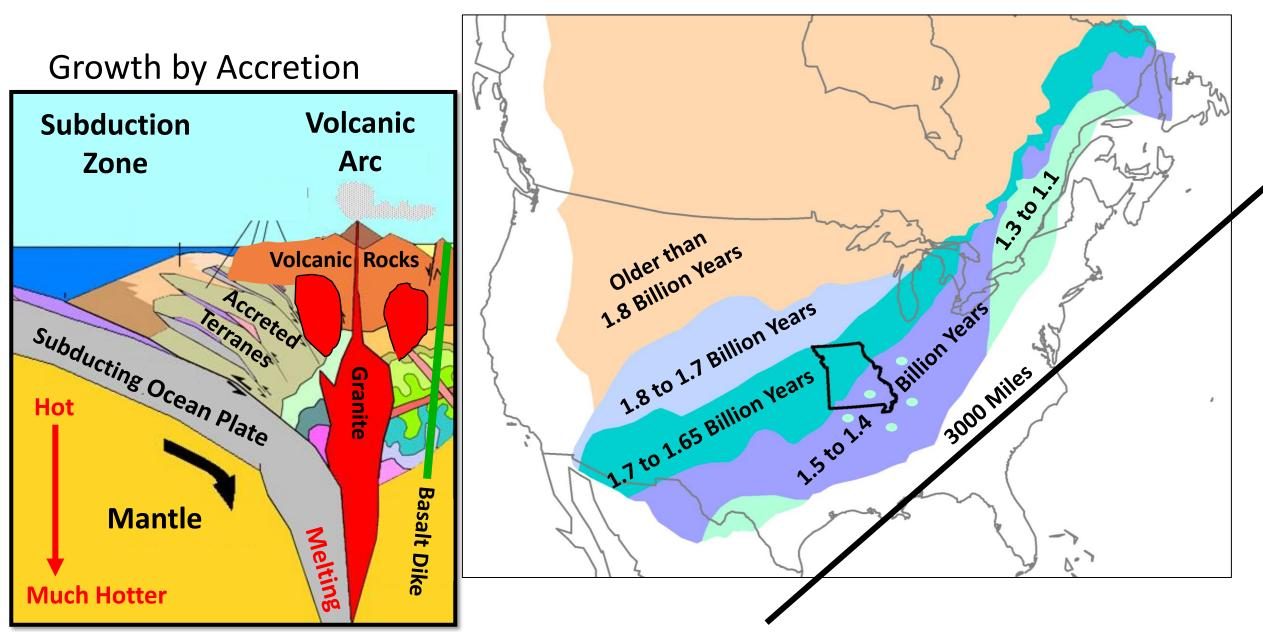
Host Iron Deposits

### Granite Intrusions

- Only granite building stone within 500 miles of St Louis
- Graniteville granite is world famous for color

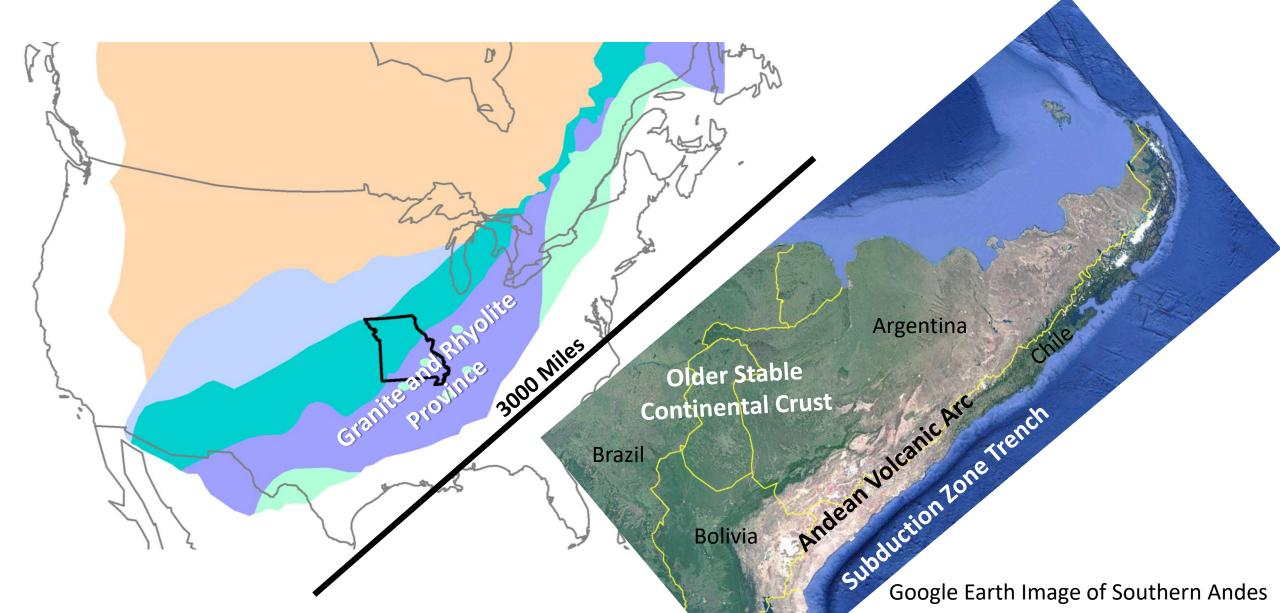
### Why are they here?

# Growth of the North American Continent




# What Did It Look Like?

#### North and South America at the Same Scale



# What Did It Look Like?

### Volcanic Family Building the Land 1500 million Years Ago

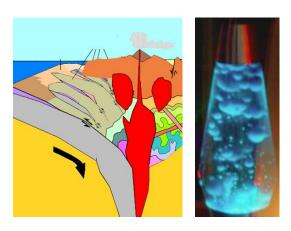


Volcanic Wasteland of Ash and Lava

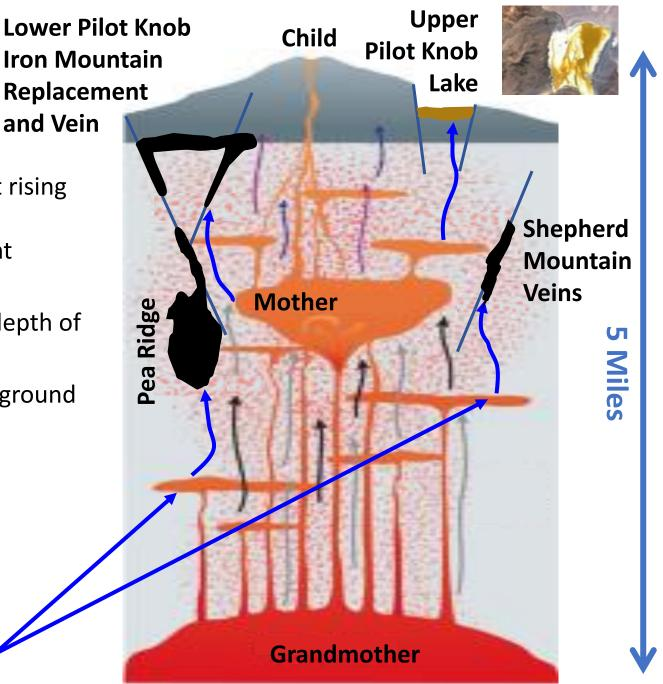
Note Brilliant Colors of Chemical Lakes

Analogous to high Andes landscape in Southern Bolivia and Northern Argentina

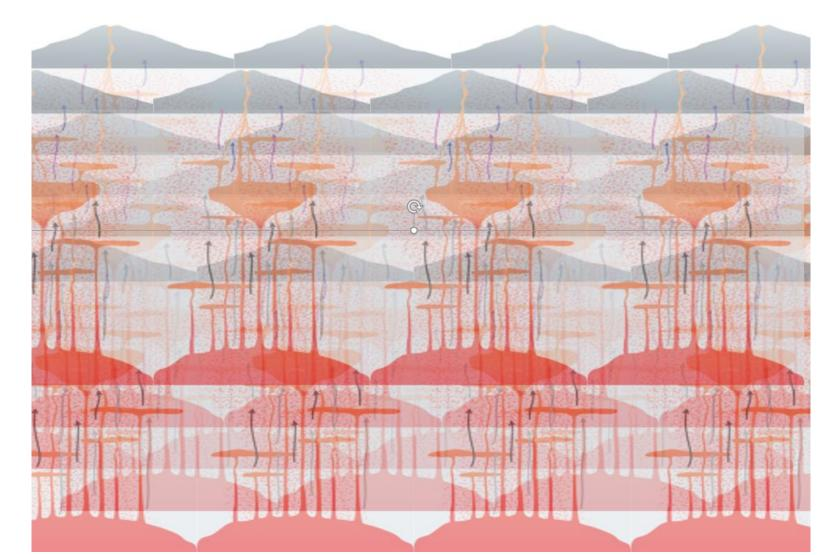
## Volcanic Family Lines and Iron Deposits



- Magmas intrude the crust rising and cooling producing descendants with different character
- Magma density controls depth of emplacement
- Most magma stays in the ground
- Deep crustal Great Great Grandmother magma
- Mid crustal Great Grandmother magma
- Upper crustal Grandmother magma
- Shallow crustal mother alternative lines
  - a) Surface eruption with Volcanic children
  - b) Crystallize in place releasing volatile children



## Generations of Volcanic Family Accumulation Create Crude Crustal Structure



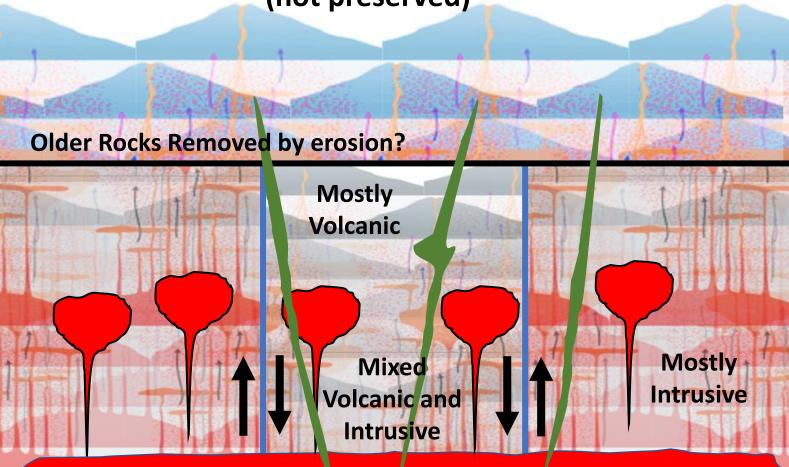
#### **Dominantly Volcanic**

#### **Mixed Volcanic and Intrusive**

#### **Dominantly Intrusive**

# 1300 Million Year Graniteville Clan Invasion

??? 1300 million year old Volcanic Rocks???
 (not preserved)



Known:

- Graniteville granites intrude older rocks
- Granites cooled slowly more than a mile below the surface
- Deep cracks allowed basaltic mantle melt to get near the surface

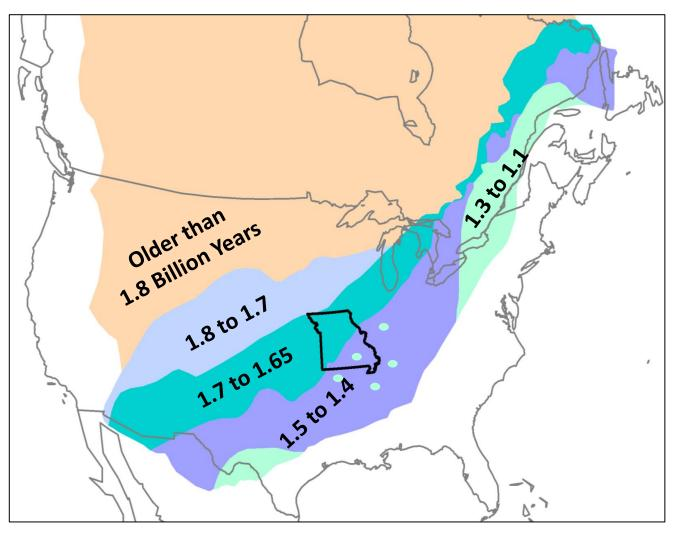
#### Inferred:

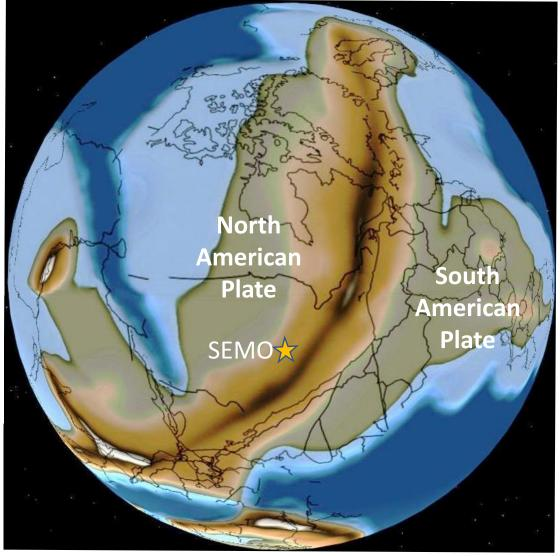
 Large-scale faulting occurred before and/or during the Graniteville Clan invasion

Faulted 1500 million year old volcanic and intrusive rocks

# 750 Million Year Continental Collision - Ouch!

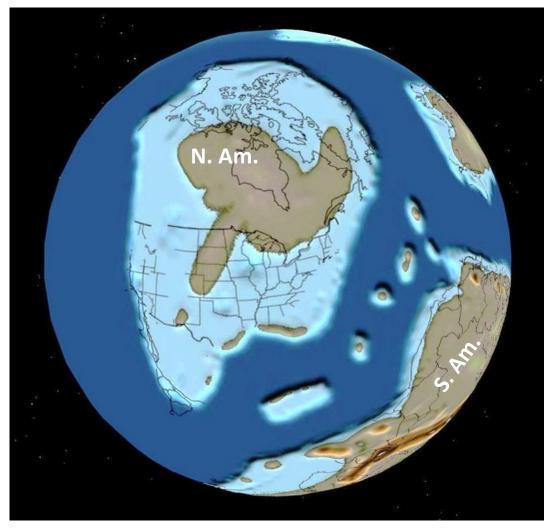
Change from accretionary growth to Himalayan collision with South America SE Missouri sees massive uplift and erosion






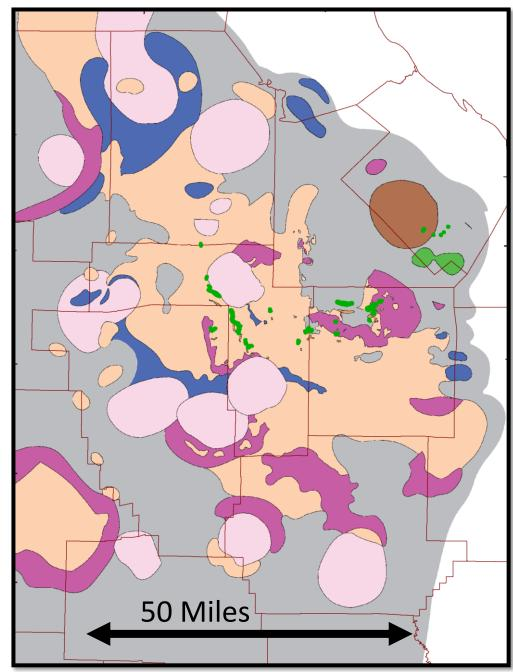
# The Great Unconformity: The Missing Years

#### **Missouri 500 Million Years Ago**

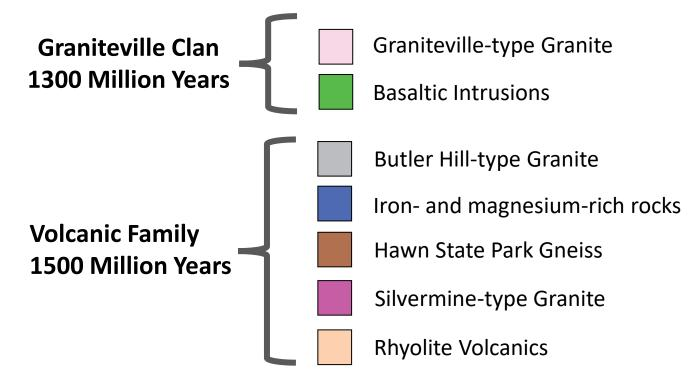


South America separates from North America and between 750 and 500 million years the mountains are eroded almost completely away. Shallow seas begin to cover North America.





St Francois Mountains Surface Geology in Late Cambrian Time

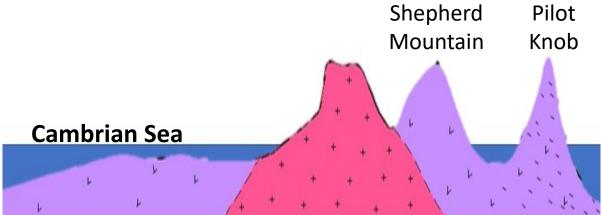


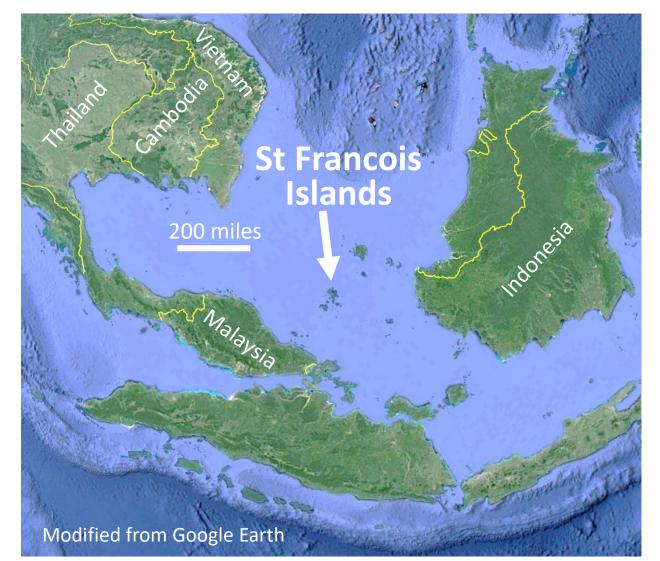
This is a 2D view! Volcanic Family still has more to say!

Modified from Day et al. 2016

# Rhyolite Volcanic Rocks Resist Weathering!

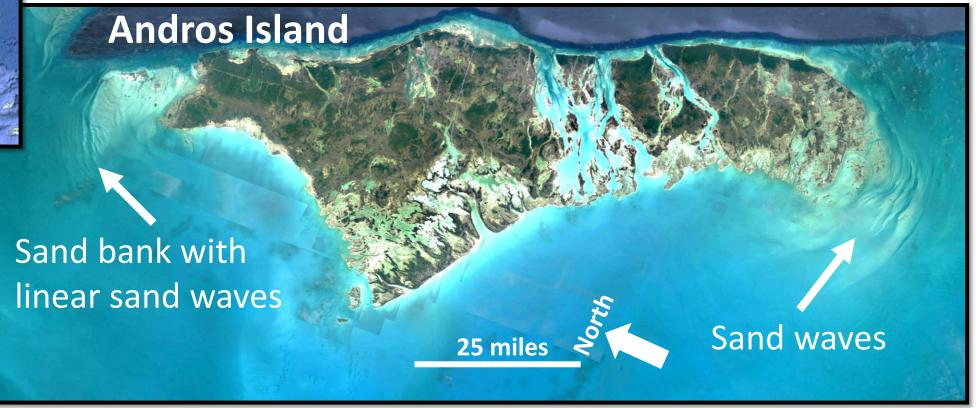








# St Francois Islands/ Great Bahama Bank Comparison



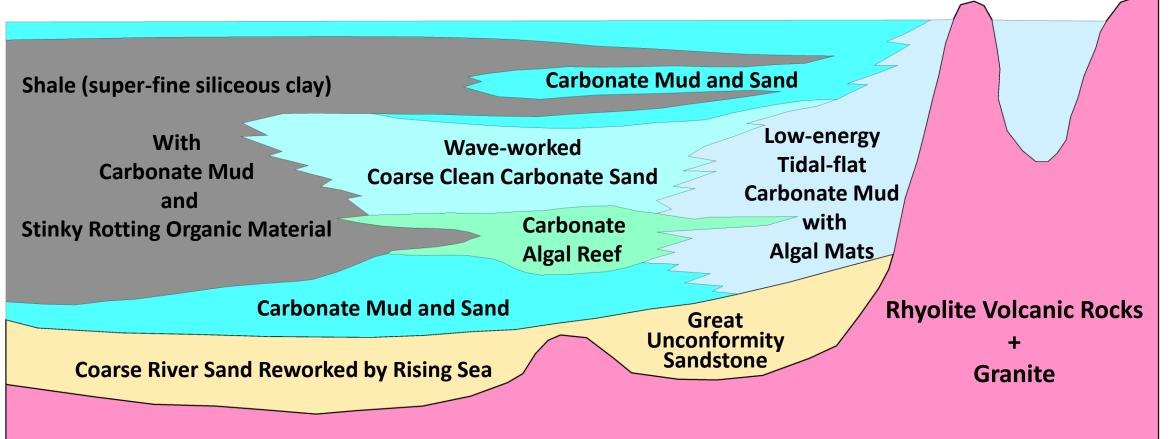
Clean shallow water – calcium carbonate precipitates from seawater to make limestone mud and sand Shoaling waves rework carbonate sediment creating sand waves and banks extending miles from the shore.

Imagery from Google Earth

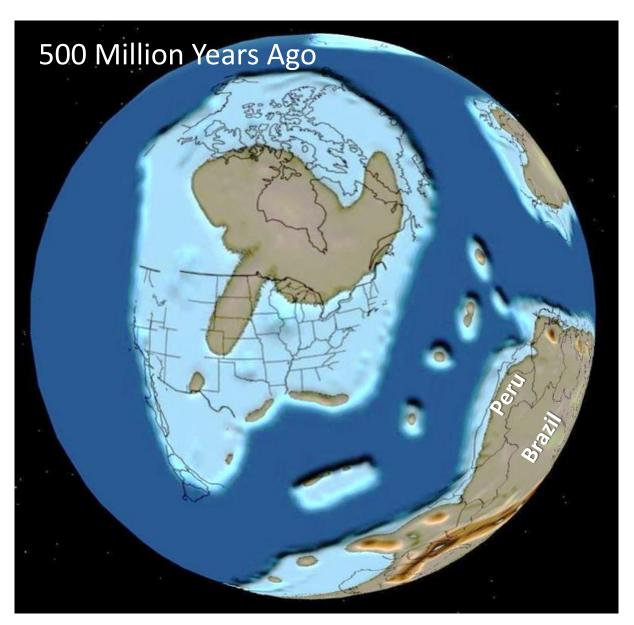
## St Francois Islands – Shoaling Cambrian Seas (500 M.Y.)

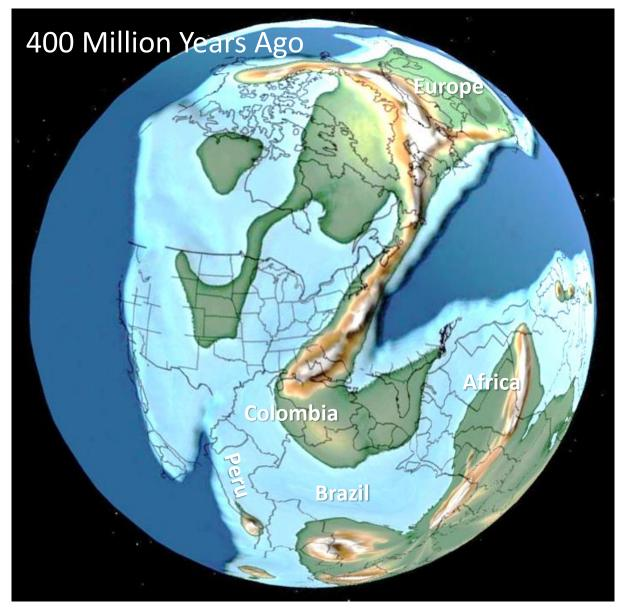
Cambrian Group families settle in the region (pun intended)

Transition from deeper water to shoaling waves separate sediments into distinct family groups.
Buried Hills



### South America Comes Back For Another Round!





# **Collisional Consequences**

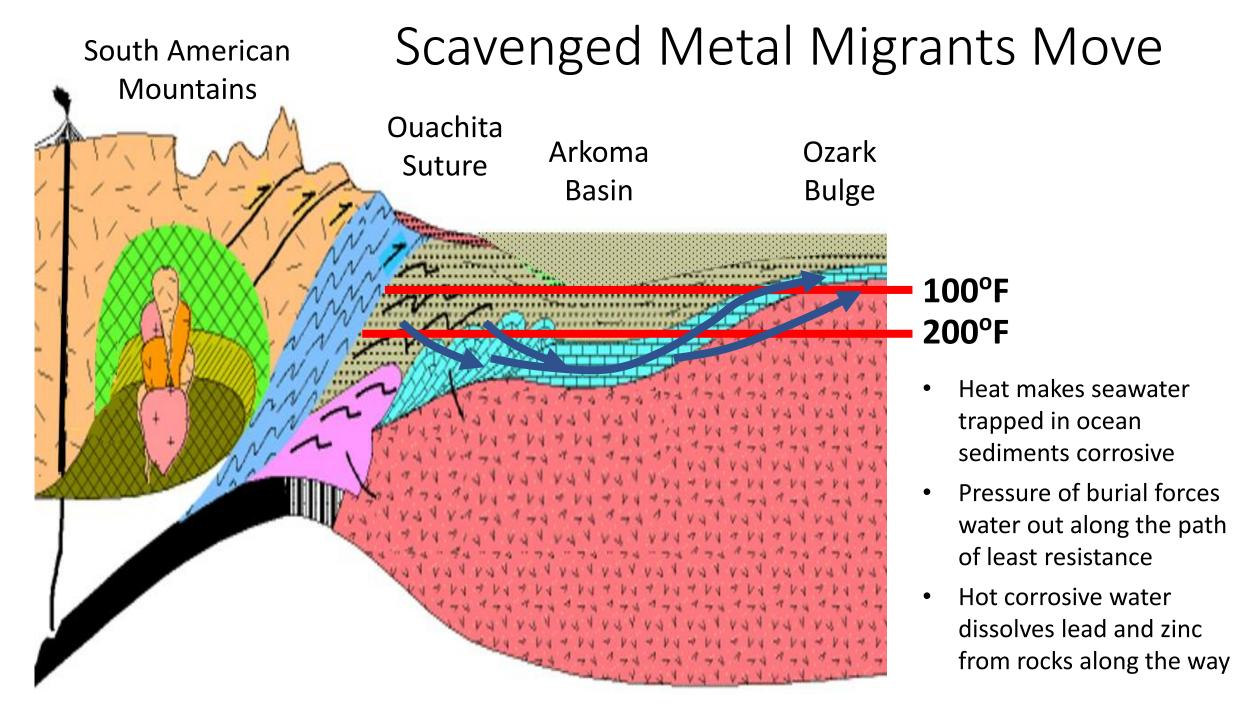
Ouachita Mountains

300 Million

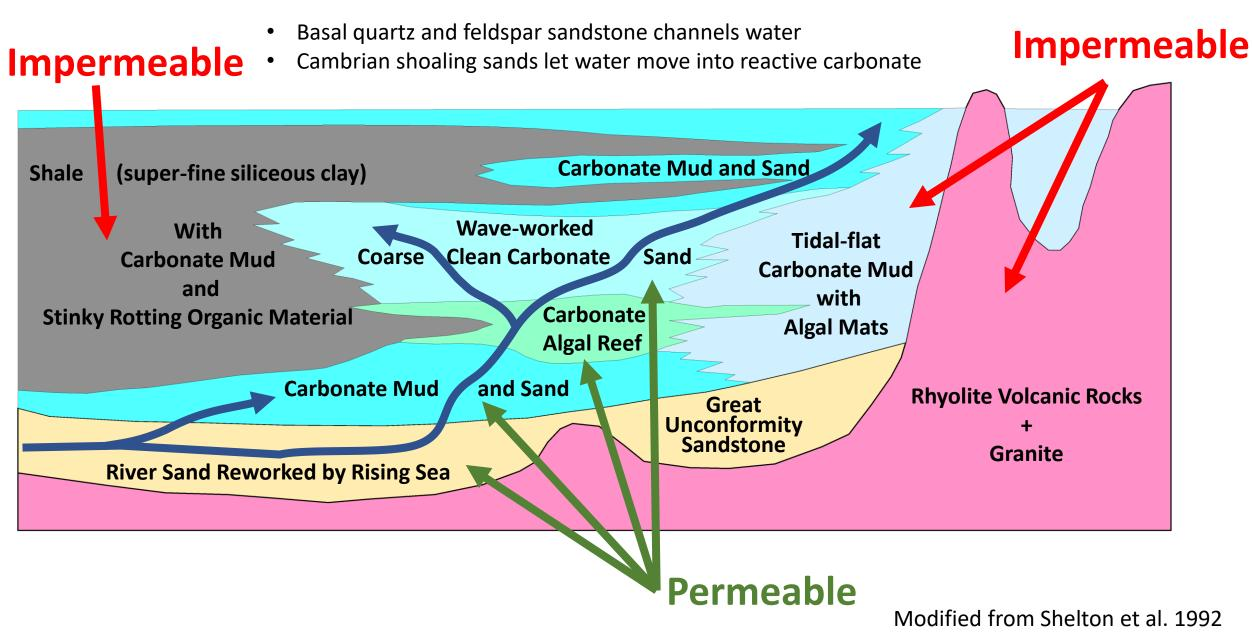
Years Ago

are pushed down and buried by sediments eroding from the collision mountains. South American Ouachita Mountains Ozark Arkoma Suture Bulge Basin **North American Precambrian Crust** 

Crust and old carbonate sediments

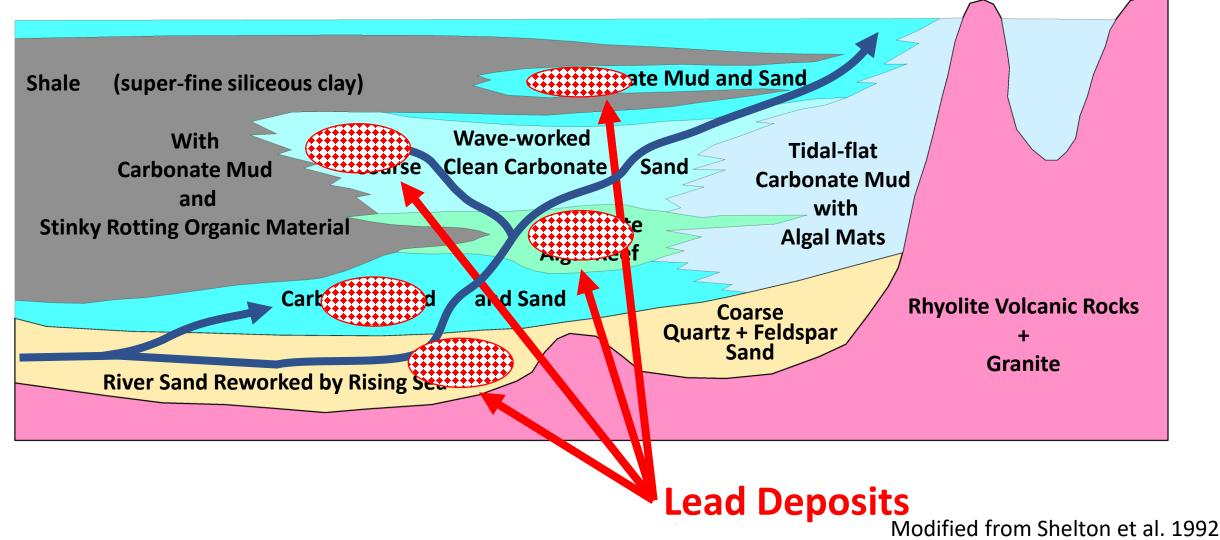


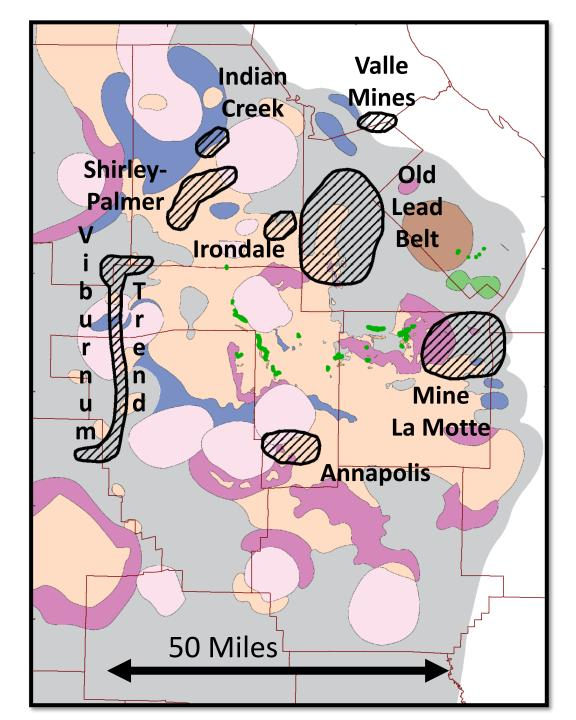
## Path of Least Resistance Leads to Cambrian Group Trap



# Lead Does Not Like Change


- Fluid moving vertically encounters different chemical environments
- Lead in the form of lead sulphide precipitates in different settings





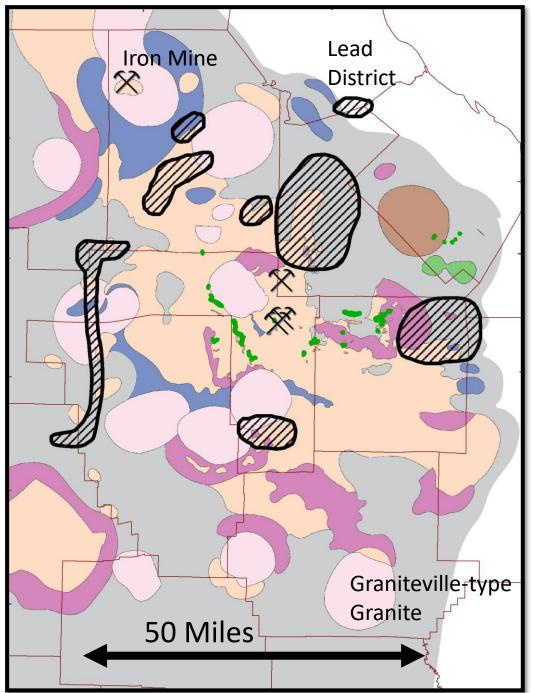
## SEMO Lead Districts St Francois Islands Andros Island Comparison

#### **Andros Island**



Andros Island and St Francois Islands at same scale

- Districts peripheral to volcanic rocks (islands)
- Scale of districts similar to Andros sand shoals
- Linear nature of sand ridges like Viburnum Trend



Ode to the St Francois Islands Volcanic Families long ago built land that could withstand the Graniteville Clan invasion

Land so strong that 800 million years later it still left hills That become islands

Where families of carbonate sand settled in shoaling Cambrian seas Leaving pathways

Which 200 million years later would trap migrating metals from the continent's edge

Creating deposits of lead that would initiate the settlement of our region